Town of Weldon Bicycle + Pedestrian Project Acceleration Plan





Steering Committee Meeting #1 April 6, 2023



# Agenda

- Introductions
- Plan Purpose
- Plan Visioning Exercise
- Community + Stakeholder Engagement
- Existing Conditions Analysis
- Group Discussion + Mapping Exercise
- Next Steps






# Introductions

#### **MCADAMS PROJECT TEAM**



Kathryn Zeringue Senior Bicycle + Pedestrian Planner Project Manager **Haley Nafissi** Bicycle + Pedestrian Planner



**Christopher Normile** Bicycle + Pedestrian Planner

# Plan Purpose

#### What is a bicycle and pedestrian project acceleration plan?

A project acceleration plan is an abbreviated plan that focuses on priority bicycle, pedestrian, and multimodal project identification and project implementation.

#### How is this type of plan helpful?

Project acceleration plans focus on efficiently identifying multimodal projects and implementation steps to foster a more walkable, bikeable and transit-friendly environment in communities that might otherwise have difficulty resourcing or funding a multimodal network plan.

# Plan Purpose

Where do people want to bike and walk in Weldon? Identify key locations people want and/or need to reach by biking and walking.

#### How do we connect to these places?

Identify corridors and appropriate facility types to connect key locations.

How do we build Weldon's bicycle + pedestrian network? Identify priority projects, implementation strategies, and funding opportunities.

How do we build a bicycle + pedestrian friendly community in Weldon? Identify policies and programs to promote biking and walking.

#### Greenway

A greenway or shared use path provides an area separate from motorized traffic for bicyclists, pedestrians, wheelchair users, skaters, joggers, etc.

Greenways offer network connectivity opportunities beyond the roadway network, as they are often located along streams, in utility corridors, and parks.



#### Sidepath

A sidepath is a bidirectional shared use path adjacent and parallel to a roadway.

Sidepaths offer a lowstress experience for bicyclists and pedestrians along network routes with high-speed or highvolume traffic.







#### Sidewalk

A sidewalk is a bi-directional path that provides a dedicated travel area for pedestrians in the transportation network.

Sidewalks are physically separated from the roadway by a curb or unpaved buffer space.



#### Separated Bicycle Lane

A separated bicycle lane is a facility for exclusive use by bicyclists that is located within or directly adjacent to the roadway and is physically separated from motor vehicle traffic by a buffered space with a vertical separation element.

Separated bicycle lanes can be designed to accommodate one-way or bi-directional bicycle travel.



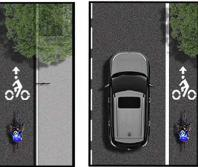
#### **Buffered Bicycle Lane / Bicycle Lane**

A buffered bicycle lane designates travel space for bicyclists in the roadway through use of pavement markings and a 1.5-4' buffer separating the bicycle lane from the adjacent travel lane.

A bicycle lane designates a travel space for bicyclists in roadway in the absence of more separated facilities.











#### **Bicycle Boulevard / Shared Lane Markings**


A bicycle boulevard is a low-stress, shared street accommodation to offer priority for bicyclists operating within a roadway shared with motor vehicle traffic.

Bicycle boulevards use a combination of pavement markings (shared lane markings), signage, and optional traffic calming measures to allow bicyclists to comfortably travel along a roadway.



#### Plan Visioning Exercise

Discussion: "What does success look like for Weldon's Project Acceleration Plan?"



#### Plan Visioning Exercise


#### **1**. Click the link in the chat:

https://app.conceptboard.com/board/p3yt-mnmb-yz7kpx8i-343d

2. Select Guest Access

3. Select a "Post-it Note" and share your thoughts on the board

### Project Schedule + Engagement Strategies



### Steering Committee

#### Role:


The Steering Committee will attend three (3) meetings where they will provide support, guidance, and oversight for progress for the Plan.

- Committee Meeting #1: Plan Vision, Goals, and Existing Conditions (Today)
- Committee Meeting #2: Draft Recommendations (June/July 2023)
- Committee Meeting #3: Draft Plan Review (August/September 2023)



### Community + Stakeholder Involvement

- Community Survey
  - Existing Conditions, Opportunities
    + Constraints, Destinations
    (March-May 2023)
- Public Meeting
  - Project Overview, Draft Recommendations, and Priority Projects (May 2023)
- Community + Stakeholder Review of Draft Plan
  - Draft Plan Review (September 2023)



# Demographics

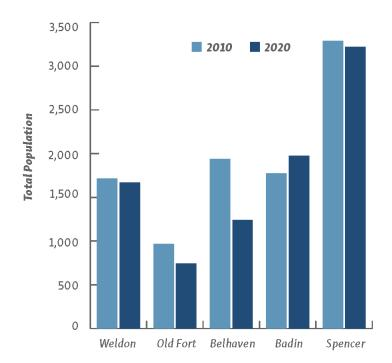
This demographic analysis informs the community engagement approach and helps to ensure recommendations meet the diverse needs of people residing in Weldon.

- Population
- Race + ethnicity
- Age
- Education
- Residents Living Below Poverty Level
- Income
- Commute
- Vehicle Access
- Employment Density

Source: US Census Bureau, 2016-2020 American Community Survey 5-year estimates.



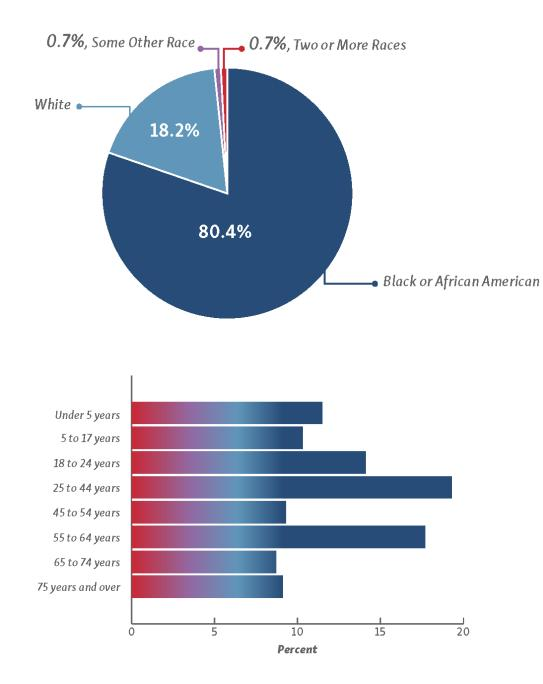
# Population





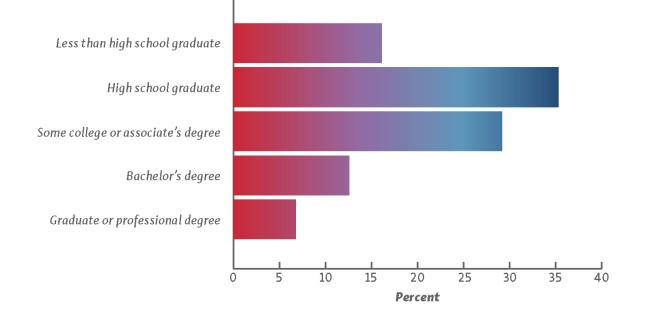
Race + Ethnicity

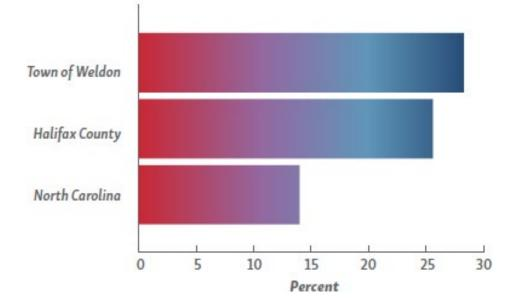




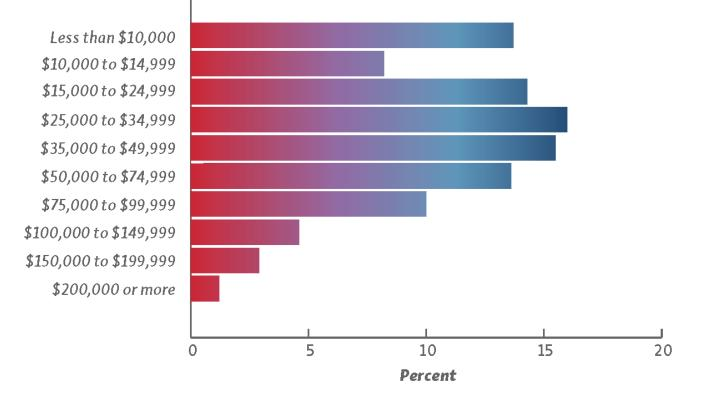
## Education

Residents Living Below Poverty Level



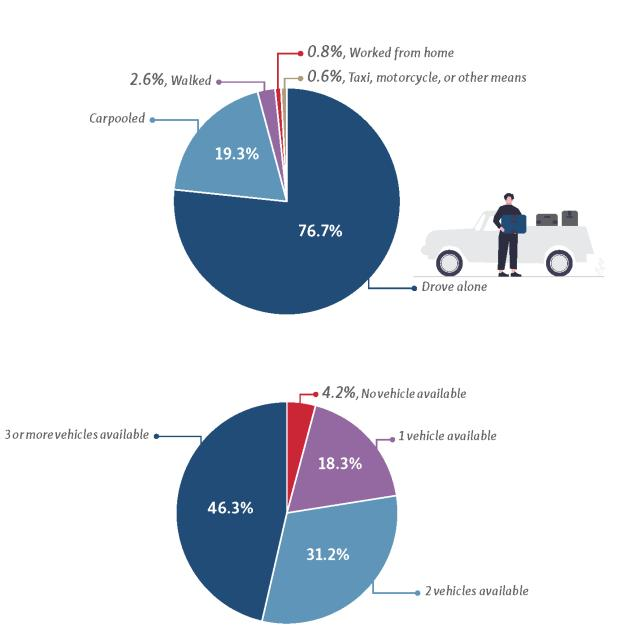


#### Income

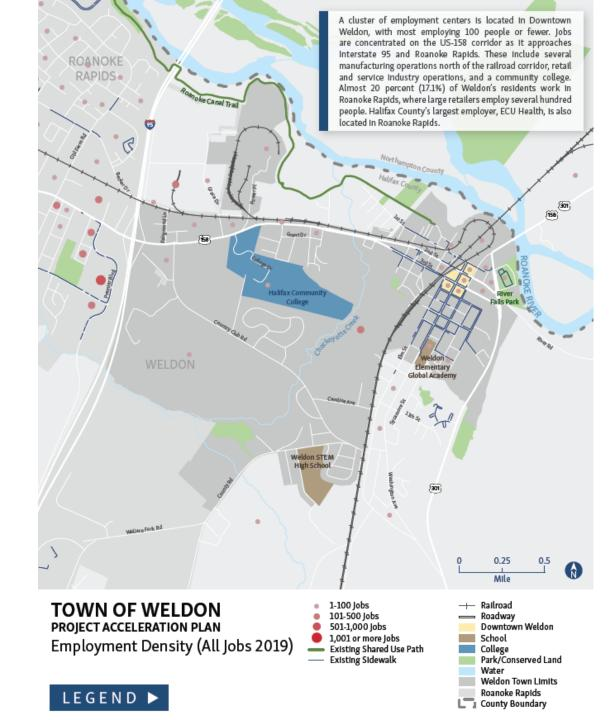


Commute Modes

Vehicle Access



# Employment Density



Previous Plan + Policy Review

#### • Town of Weldon Downtown Façade Improvement Program (2022)

• Encourages investment in downtown storefronts, including sidewalks, landscaping, and other improvements to the pedestrian experience.

#### • Town of Weldon Land Development Plan (2006)

• Envisions an expanded active transportation network with greenways connecting Roanoke Canal Trail to River Falls Park, adding sidewalks to major corridors such as US-158, and improving landscaping and lighting along roadways.

#### • Roanoke Rapids Urban Area Comprehensive Transportation Plan (2008)

 Recommends bicycle improvements on US-158, US-301, and W 2<sup>nd</sup> St, and sidewalks along roads including US-158, W C Rivers Dr, E 3<sup>rd</sup> St, E 5<sup>th</sup> St, Washington Ave, Country Club Rd, and County Rd. Also recommends improvements and maintenance to existing sidewalks.

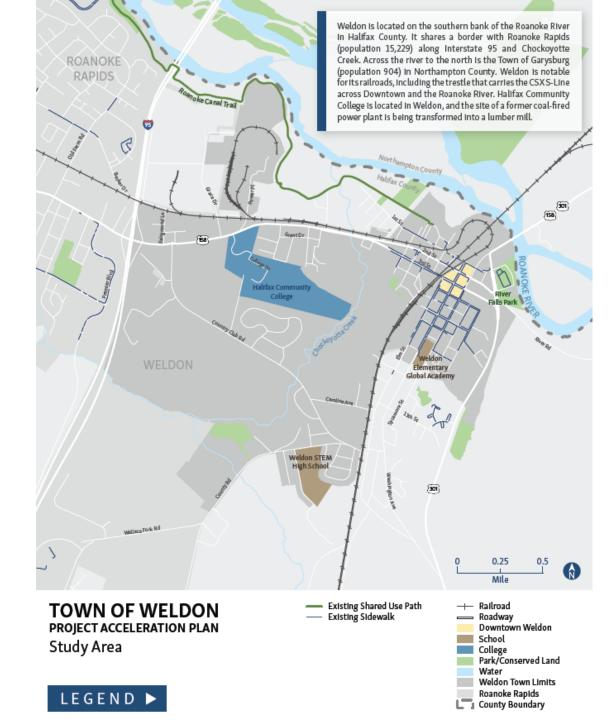
#### Town of Weldon Zoning Ordinance (2008)

• Requires site plans to include sidewalks, trails, and pedestrian paths, and to reserve a portion of open space for active recreation use.

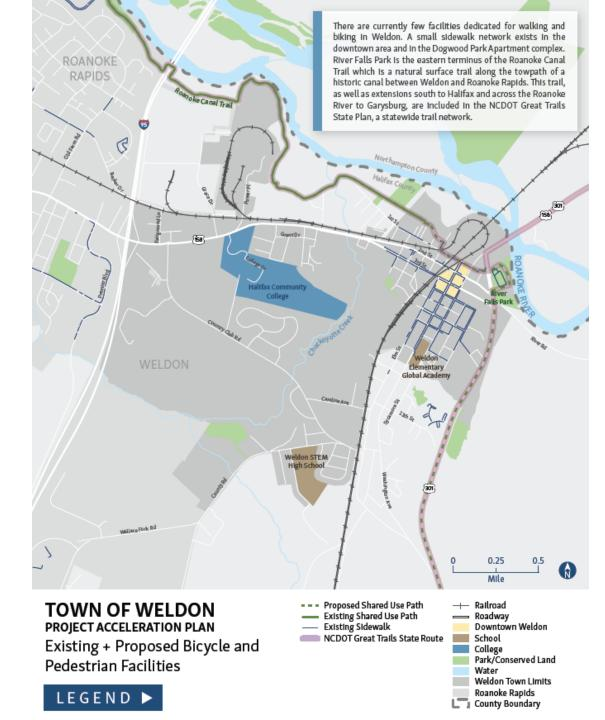
#### • Town of Weldon Subdivision Regulations (2009)

• Requires sidewalks be 5ft in width with a 4ft planting strip and on both sides of the street in all zoning districts but R-20 (one side required) and R-40 (not required). Crosswalks are required where considered necessary by the Planning Board.

# Study Area



Existing + Proposed Bicycle and Pedestrian Facilities



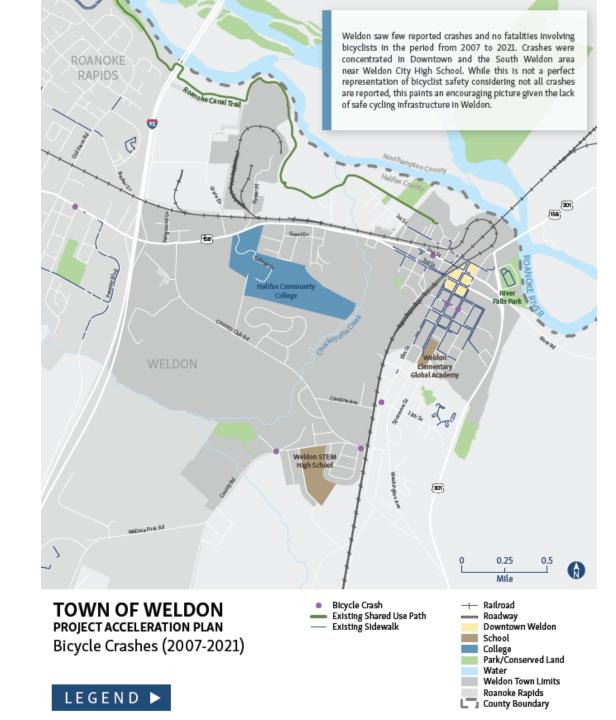
### Existing Conditions: Downtown



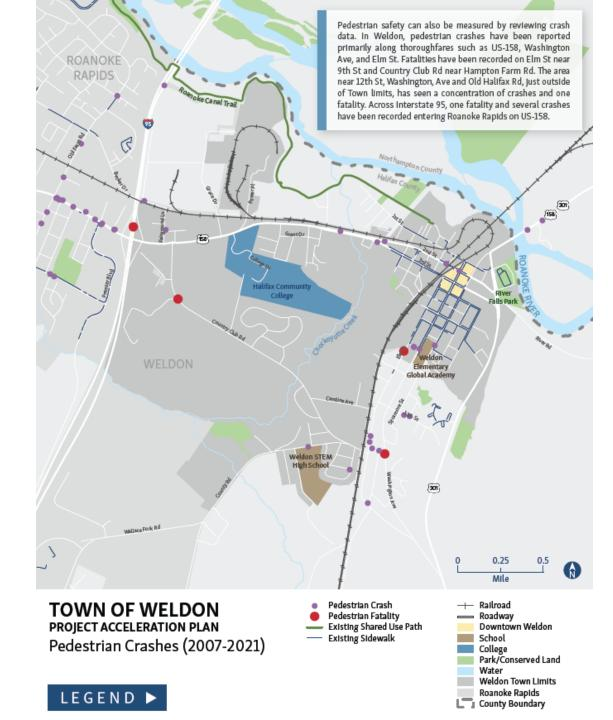
# Existing Conditions: Existing Trail Facilities



Bicycle Crashes (2007-2021)



Pedestrian Crashes (2007-2021)



# Existing Conditions: Safety Concerns

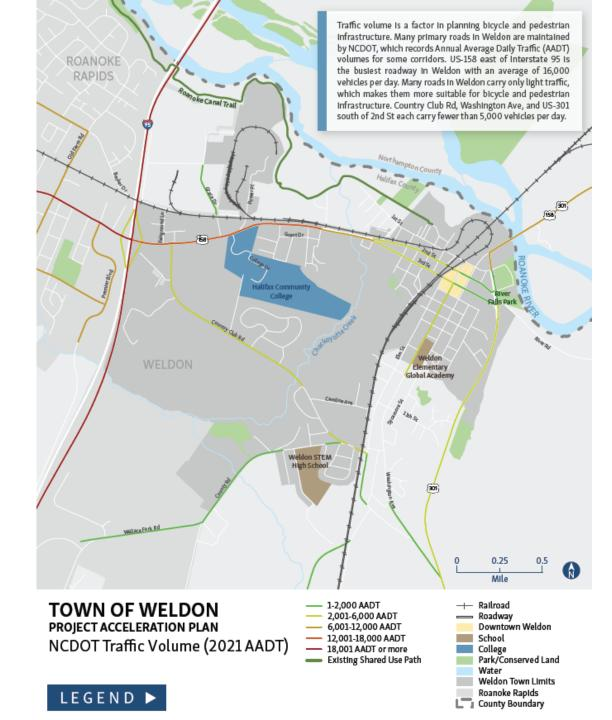


### Existing Conditions: Barriers





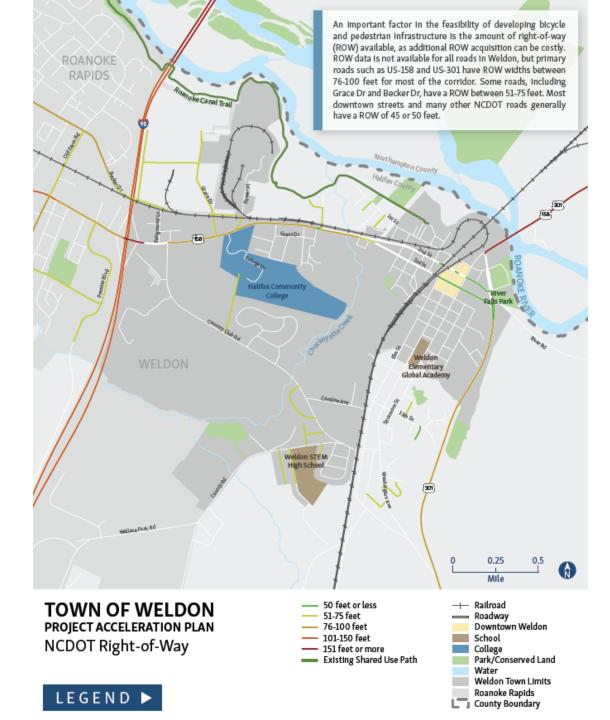
# NCDOT Traffic Volume (AADT)



### NCDOT Speed Limits



### NCDOT Right-of-Way



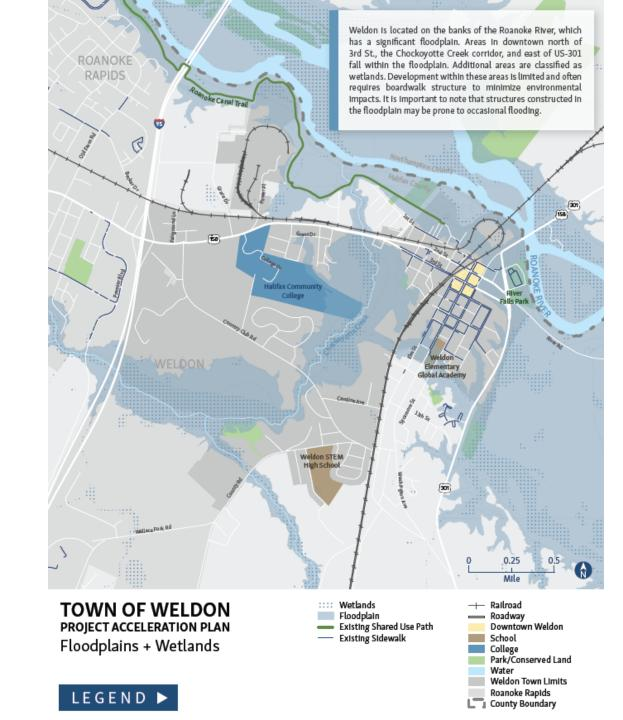
### NCDOT STIP Projects (2020-2029)



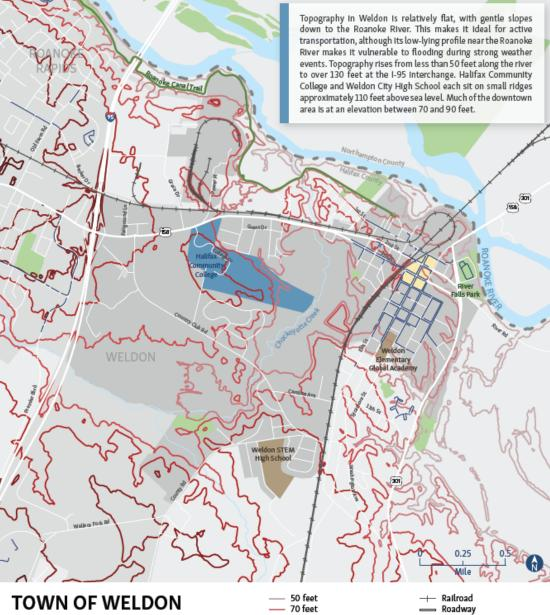
#### NCDOT HMIP Projects (2023-2027)

Roadway resurfacing can provide an opportunity to implement on-road bicycle and pedestrian infrastructure in a faster and more cost-effective manner. NCDOT is required to maintain a five-year Highway Maintenance Improvement Program (HMIP) which identifies planned roadway preservation, rehabilitation, and resurfacing projects. In Weldon, resurfacing is scheduled for Country Club Rd in 2023. Trueblood Rd, just outside of Town limits, is scheduled for pavement preservation in 2023 and resurfacing in 2026. B 0.25 Mile 0.5 G 2023 Resurfacing TOWN OF WELDON eee 2023 Preservation - Roadway PROJECT ACCELERATION PLAN Downtown Weldon 2026 Resurfacing - Existing Shared Use Path School NCDOT HMIP Projects (2023-2027) ---- Existing Sidewalk College Park/Conserved Land Water Weldon Town Limits Roanoke Rapids LEGEND 🕨 County Boundary

### Floodplains + Wetlands



# Topography



---- 90 feet

----- 110 feet

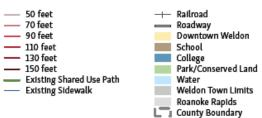
— 130 feet

— 150 feet

---- Existing Sidewalk

PROJECT ACCELERATION PLAN Halifax County Topography





Group Discussion + Mapping Assessment

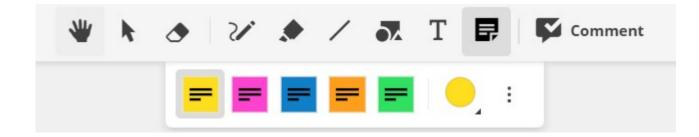
#### **1.** Click the link in the chat:

https://app.conceptboard.com/board/p3yt-mnmb-yz7kpx8i-343d

2. Select Guest Access



3. Select a "Post-it Note" and share your thoughts on the board



### Next Steps + Questions

#### Next Steps

- Online Survey Launch (April)
- Survey Analysis (Mid-Late May)
- Draft Recommendations (May/June)

#### **Questions?**

Kathryn Zeringue, Senior Bicycle + Pedestrian Planner **zeringue@mcadamsco.com** 



